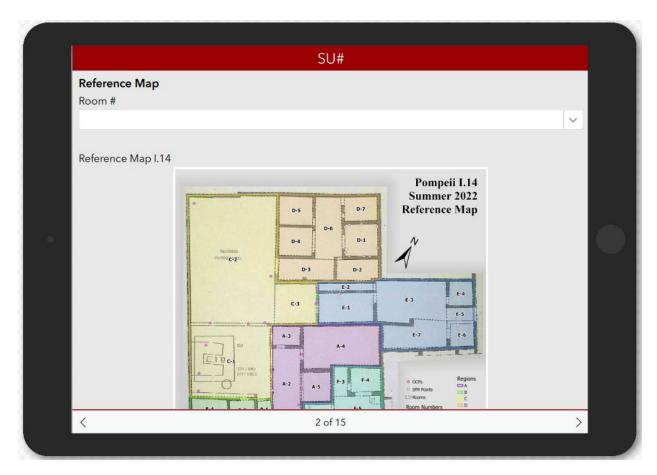
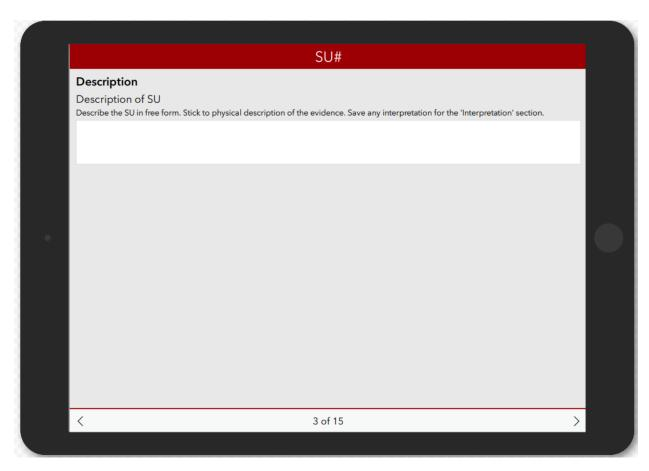
		SU# 205	· A			
		30# 203	04			
Context Information						
Archaeological Area # *						
1000 • 2000	3000	4000	5000	6000	7000	
SU # *						
This is the 4-digit number of the stra	atigraphic unit design	nated by the trench	supervisor.			
2054						$\otimes$
Supervisor *						
Full name						
Allison L.C. Emmerson						$\otimes$
						23/
Form started						
Record the date and time the SU for					0.0454	
Wednesday, July 20, 20	22				© 2:34 PM	$\otimes$

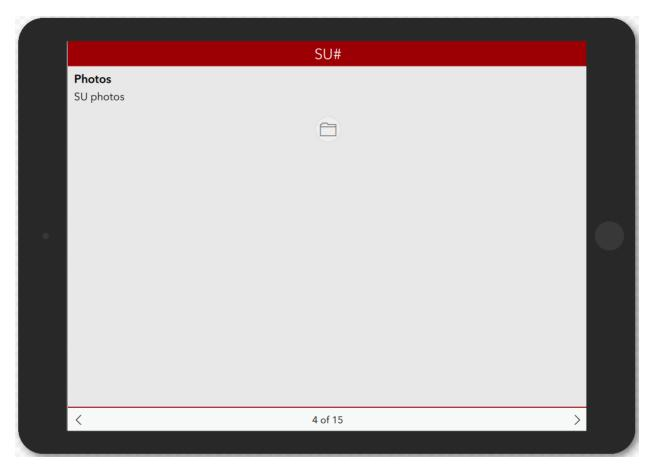
Supplemental Figure 1. Screenshot of page 1 of 15 of the SU form.



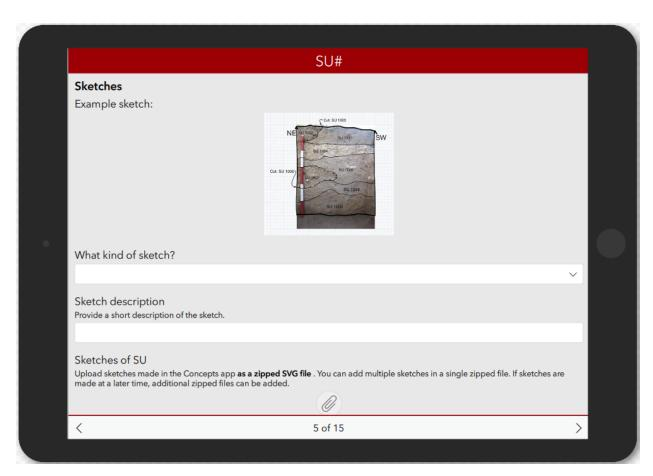
Supplemental Figure 2. Screenshot of page 2 of 15 of the SU form.



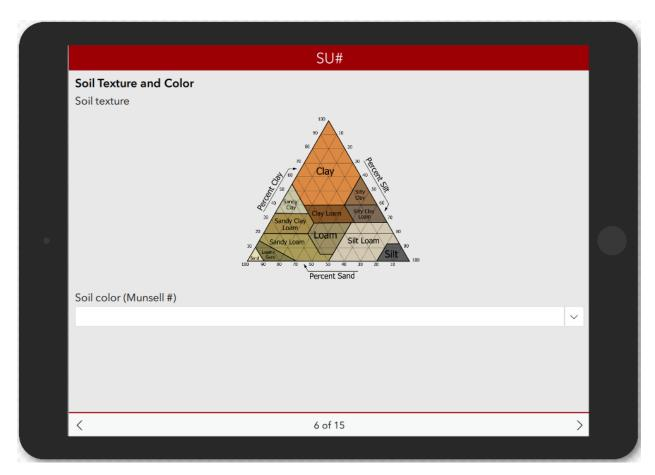
Supplemental Figure 3. Screenshot of page 3 of 15 of the SU form.



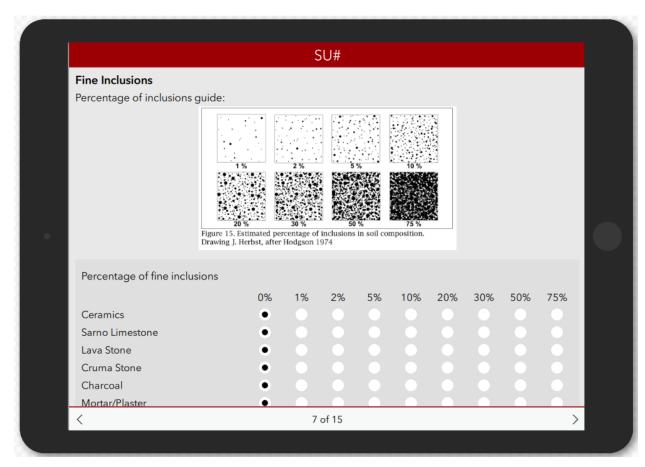
Supplemental Figure 4. Screenshot of page 4 of 15 of the SU form.



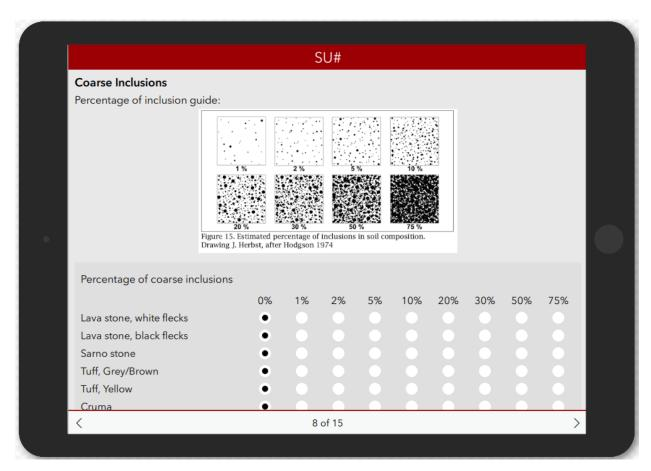
Supplemental Figure 5. Screenshot of page 5 of 15 of the SU form.



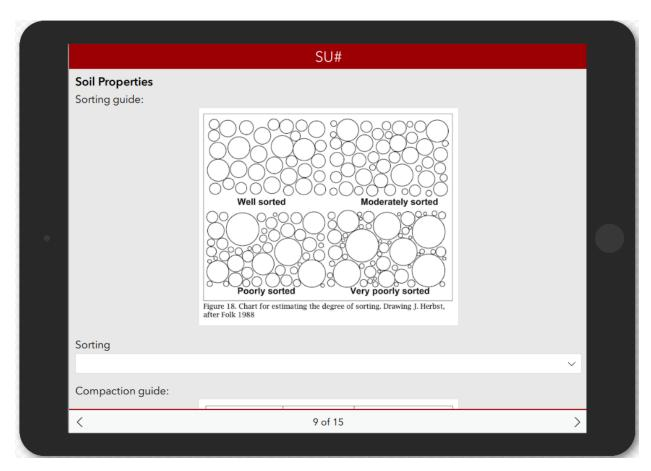
Supplemental Figure 6. Screenshot of page 6 of 15 of the SU form.



Supplemental Figure 7. Screenshot of page 7 of 15 of the SU form.



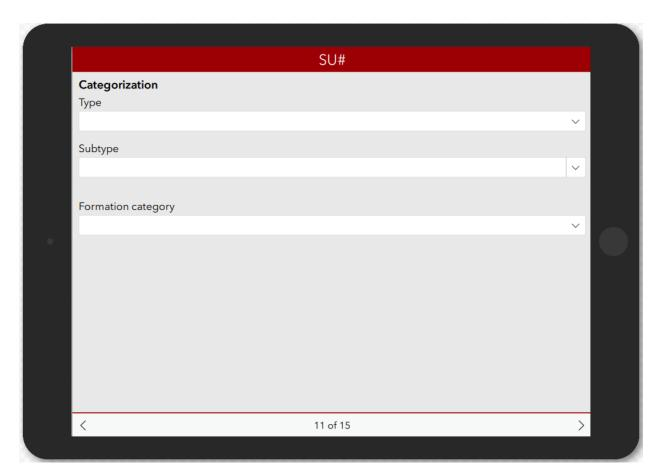
Supplemental Figure 8. Screenshot of page 8 of 15 of the SU form.



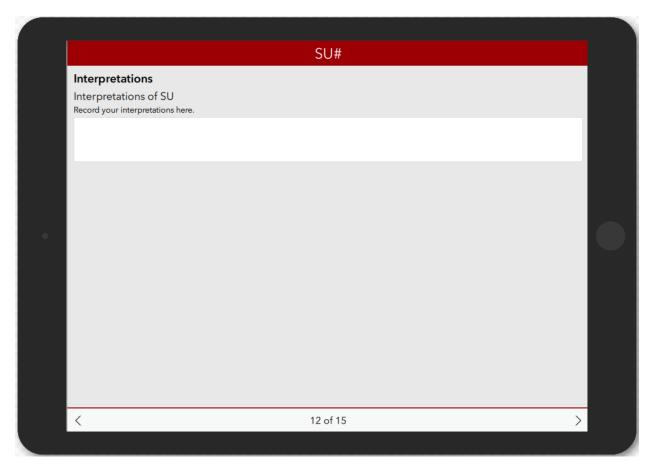
Supplemental Figure 9. Screenshot of page 9 of 15 of the SU form.

	SU#	
SU relationships		
Above Previous SU#s that were found above the pre-	resent context (SU).	
SU # This is the context (SU) currently being recor	rded.	
Below		
These are the SUs that are located below the	e present context (SU).	
Abutting		
Cutting		
<	10 of 15	>

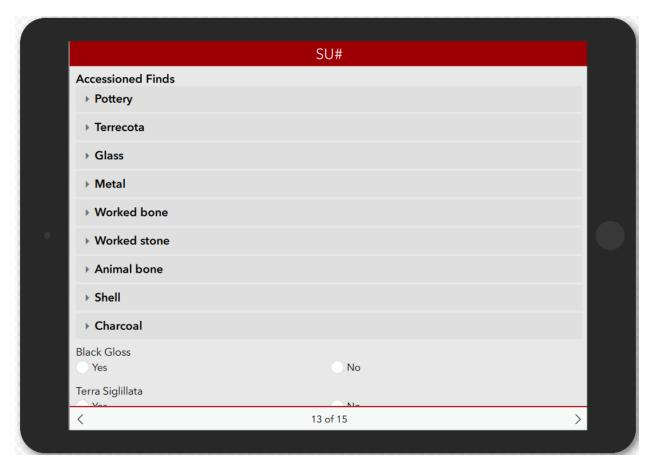
Supplemental Figure 10. Screenshot of page 10 of 15 of the SU form.



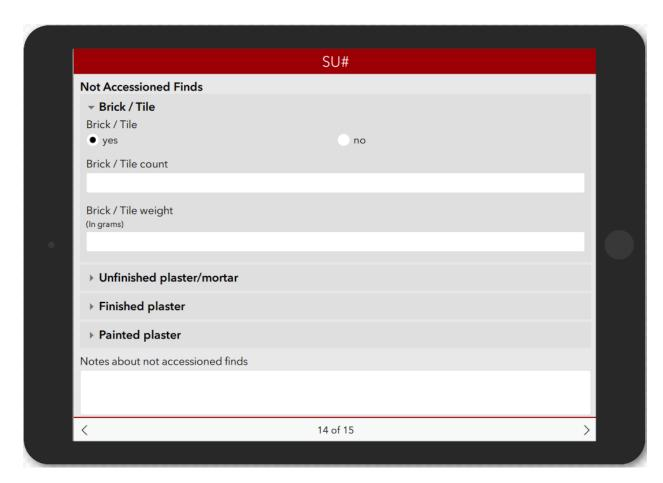
Supplemental Figure 11. Screenshot of page 11 of 15 of the SU form.



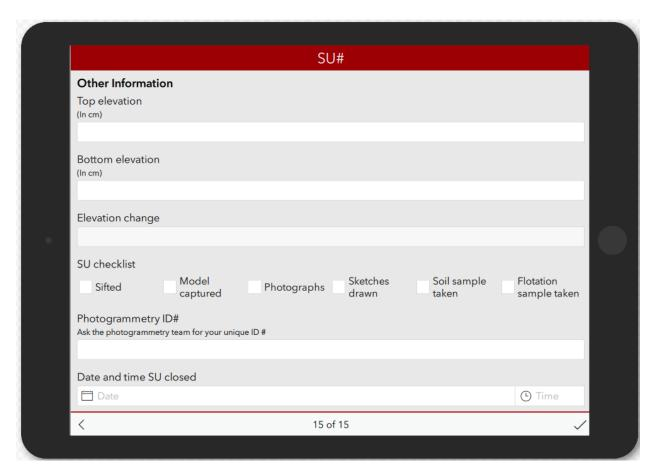
Supplemental Figure 12. Screenshot of page 12 of 15 of the SU form.



Supplemental Figure 13. Screenshot of page 13 of 15 of the SU form.



Supplemental Figure 14. Screenshot of page 14 of 15 of the SU form.



Supplemental Figure 15. Screenshot of page 15 of 15 of the SU form.